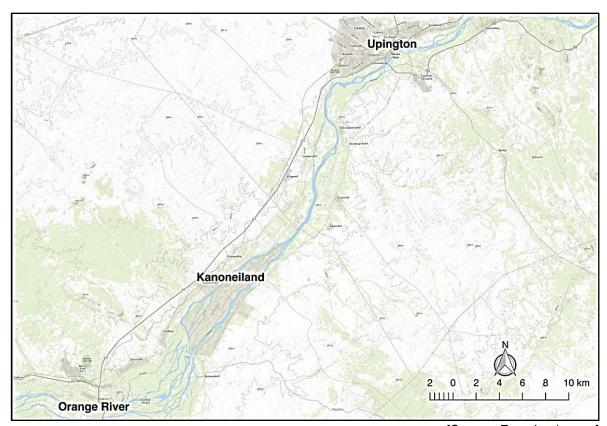
## Photograph 1: Aerial view of Kanoneiland in the Northern Cape



[Source: <a href="http://experiencenortherncape.com/visitor/cities-and-towns/kanoneiland">http://experiencenortherncape.com/visitor/cities-and-towns/kanoneiland</a>]

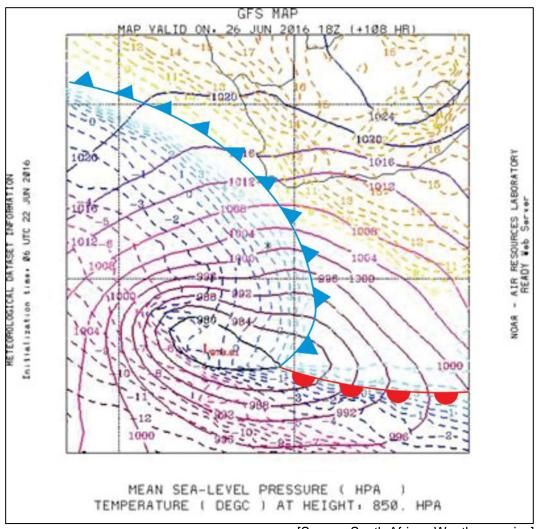
Figure 6: Location of Kanoneiland in relation to Upington



[Source: Examiner's map]

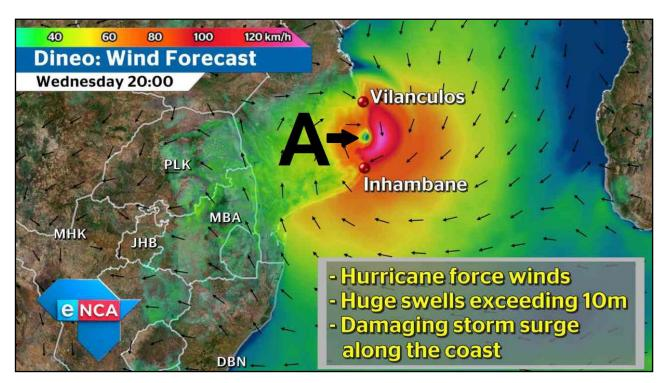
IEB Copyright © 2018 PLEASE TURN OVER

Figure 7: Thematic weather map showing air pressure and temperature



[Source: South African Weather service]

Figure 8: Weather advisory report by eNCA as tropical cyclone Dineo made landfall



[Source: eNCA 15 February 2017]

## Photograph 2: River valley in Mpumalanga



[Source: Examiner's photograph]

Photograph 3: Rural settlement in KwaZulu-Natal



[Source: C. Nel]

Photograph 4: An informal settlement in South Africa



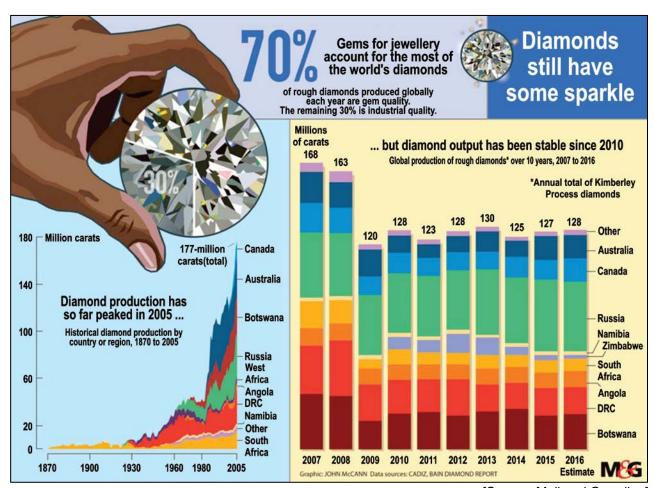
[Source: Examiner's photograph]

## Photograph 5: Businesses on a street corner in Cape Town



[Source: Examiner's photograph]

Figure 17: Infographic on the diamond mining industry



[Source: Mail and Guardian]