


## Photograph 1: Google Earth Image of Emalahleni – Questions 1.2.3 and 1.2.4

PLEASE TURN OVER

IEB Copyright © 2015



## Photograph 2: NOAA's GOES – East satellite on 13 October 2014 – Question 2.2

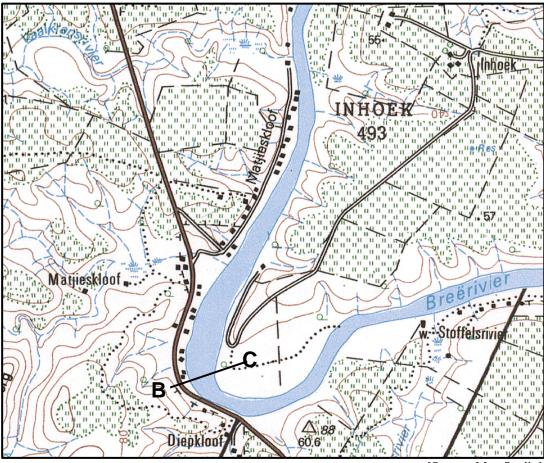
[Source: <www.nasa.gov>]

Photograph 3: Prince Albert Valley, Western Cape – Question 2.3



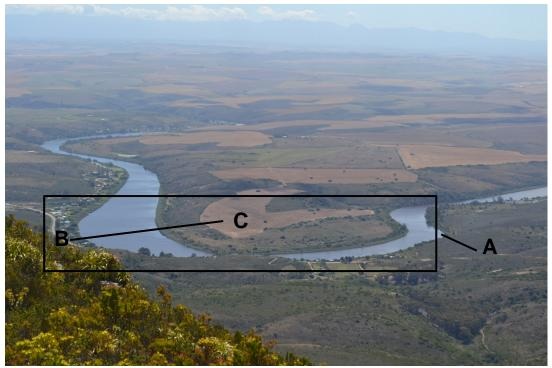
[Examiner's photograph]

## Figure 7: A topographic map extract of the Breede (Breë) River, Western Cape (3420BC MALGAS) – Question 2.4



[Source: Map Studio]

Photograph 4: Fluvial features of the Breede River – Question 2.4



[Examiner's photograph]